

TH 10, (Red River to TH 336)

TH 75, (20th Avenue South to Main Avenue)

& Center Avenue (Red River to 8th Street)

Corridor Studies

Metro COG

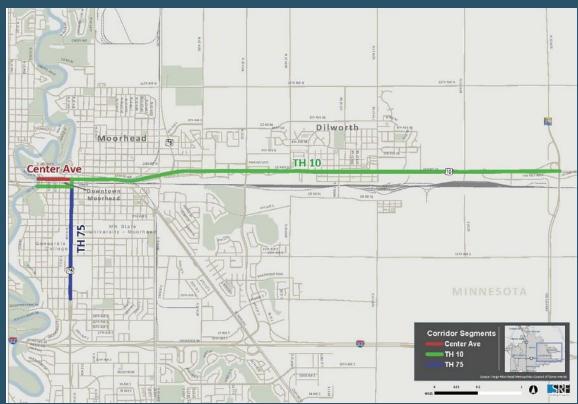


City of Moorhead Committee of the Whole Meeting



Corridor Study Limits

- Center Avenue (Red River to 8th Street)
- TH 10 (Red River to TH 336)
- TH 75 (20th Ave S to Main Avenue)



Project Overview

• Study Need:

- Primarily due to congestion, safety, and access issues in and throughout the area
- Pavement condition:
 - Will require rehabilitation within the next 10 to 15 years along TH 75 and TH 10
 - Will require reconstruction within the next 10 years along Center Ave
- Utilities along portions of the corridors need replacement or upsizing

Project Overview

Study Goal:

- To identify and define future multimodal improvement needs
 - Coordinate with Main Ave Corridor Study in ND

• <u>Today's Meeting Goal</u>:

- Inform City Council of study process and progress, including:
 - Review issues and needs of each corridor
 - Evaluation of previously reviewed alternatives
 - Next steps and Implementation Plan

Public Involvement Process

- 2 Public Input and 2 Focus Group Meetings
- 4 Study Review Committee Meetings
- Presentation to EDA
- Presentation to MnDOT Management
- Environmental Agency Coordination
- Project Website and Facebook Site
- Today's Presentation





Development & Evaluation of Alternatives

- Developed alternatives to mitigate issues; took into account vision and design parameters
- Used technical evaluation criteria tied to purpose and need principles, as well as other environmental factors (Applied a rating system of 1 to 5)
- Included other non-technical evaluation factors (i.e., cost, public input, and SRC ranking)
- Removed some alternatives from future consideration because they did not respond to the purpose/need for the project or were deemed technically not feasible

CENTER AVENUE RED RIVER TO 8TH STREET

Center Avenue Corridor Issues

- Pavement Conditions
 - Overall Condition Index (OCI) is poor to fair
- Water mains need replacement
- Poor mobility with railroad operations
- High Number of Access Points
 - 37 access points per mile; 2 times higher than standards

Center Avenue Corridor Issues

- High Vehicle Crash Locations
 - Intersections exceed critical crash rate and crash severity rate for a 4-lane undivided urban roadway
- Bicycle and Pedestrian Safety and Mobility
 - System gaps identified at 4th Street
 - Obstructed sidewalks



Figure 15 Center Avenue Build Alternative A



Figure 16 Center Avenue Build Alternative B



Center Avenue (Red River to 8th Street)

Alternative	Cost**	Public Comments	SRC Ranking	Does the Alternative Move Forward?
No Build	\$0 (construction)	None Received	3	Yes
 Build Alternative A:*** Reduces queues, except at 4th Street; queues will increase eastbound. Enhances bicycle network through on- street bike lanes on the Center Avenue/NP Avenue Bridge. 	\$3.2M (construction)	Mostly Positive	Recommended	Yes
Build Alternative B:***Reduces queues.	\$3.2M (construction)	Mostly Positive	2	Yes

** Cost estimates do not include right of way or relocation costs, only estimates of construction costs.

*** Each Build Alternative has the following impacts:

- Improves pavements (full reconstruction) and utilities.
- Improves safety.
- Closes 1 access point
- Removes 40 off-street parking spaces.
- Includes 5,500 s.f. of ROW acquisition.
- Upgrades sidewalks and streetscaping.

Center Avenue Implementation

- Can be funded:
 - 100% Local Funds
 - 100% MSA Funds
 - Combination of Local & MSA Funds
 - Mix of Federal STP Funds, MSA Funds, & Local Funds (Environmental Document would be required)
- Project should be completed no later than 10 years (2023)

TH 10 RED RIVER TO TH 336

TH 10 Corridor Issues

- Pavement Conditions
 - MnDOT RQI poor from Red River to CR 9; fair to TH 336
- At-grade rail crossing of TH 10 between Center and Main Avenue has a high vehicle/rail exposure
- Limited Existing ROW
 - Private property may need to be purchased
- High Number of Access Points
 - Corridor ranges from 1.5 to 4 times higher than standard



TH 10 Corridor Issues

- High Vehicle Crash Locations
 - 8th St/Main Ave and 8th St/Center Ave intersections
 - 7 of 15 intersections exceed crash severity rate
- Congestion and Intersection Geometries
 - At-grade RR crossings and signal preemption
 - Significant delay at 8th St/Main Ave intersection (existing Level of Service D)
- Bicycle and Pedestrian Safety and Mobility
 System case
 - System gaps

TH 10 Alternative Development & Evaluation

- TH 10 developed and evaluated as five segments (Moorhead includes segments 1, 2 and 3)
- All Build alternatives and subalternatives include pavement rehabilitation costs



Figure 3 TH 10 Build Alternative A (Segment 1)





TH 10 Segment 1 (Red River to 8th Street)

Alternative	Cost**	Public Comments	SRC Ranking	Does the Alternative Move Forward?
No Build	\$0 (construction)	None Received	Not Recommended	Yes
Build Alternative A:***Closes three access points.	\$2.2M (construction)	Mixed	Recommended	Yes
 Subalternative 5th Street Counter Flow:*** Closes one more access point than Build Alternative A. Reduces circuitous travel with 5th Street one-way to two-way conversion. Increases vehicle conflicts at TH 10/ 5th Street intersection with the two-way conversion. 	\$0.1M (construction)	Mixed/ Mostly Negative	Not Recommended	No

- ** Cost estimates do not include right of way or relocation costs.
- *** Each Build Alternative and Subalternative has the following impacts:
 - Improves pavements.
 - Reduces delay at 8th Street.
 - Reduces queues on TH 10.
 - Removes 20 on-street parking spaces.
- Improves safety.

•

•

•

•

- Includes 4,000 s.f. of ROW acquisition.
- Upgrades sidewalks and streetscaping.
 - Provides opportunity for property redevelopment.

Figure 5 TH 10 Build Alternative A (Segment 2)



Figure 6 TH 10 Build Alternative B – 11th Street (Segment 2)

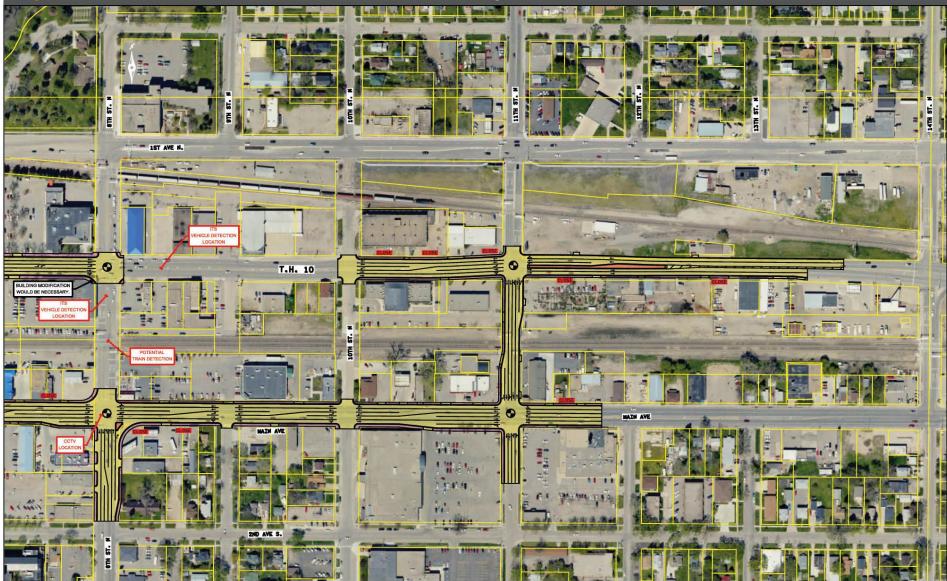


Figure 7 TH 10 Build Alternative C – Underpass (Segment 2)



TH 10 Segment 2 (8th Street to 14th Street)

Alternative	Cost**	Public Comments	SRC Ranking	Does the Alternative Move Forward?
No Build	\$0 (rehabilitation)	None Received	4	Yes
 Build Alternative A:*** Closes 12 access points. Includes 8,500 s.f. of ROW acquisition. Removes six on-street parking spaces. 	\$1.7M (rehabilitation)	Mostly Positive	3	Yes
 Build Alternative B 11th Street:*** Reduces queues on TH 10. Closes eight access points. Includes 14,000 s.f. of ROW acquisition. 	\$2.6M (rehabilitation)	Mostly Positive	Recommended	Yes
 Build Alternative C Underpass:*** Reduces queues on TH 10. Closes 31 access points. Includes 306,000 s.f. of ROW acquisition (includes buildings). 	\$37.1M (rehabilitation)	Mostly Positive	2	This alternative will be re- evaluated as part of a future vehicle/rail operation study.
		*** Each Bu •	ild Alternative has the Improves pavements.	- ·
• Improves pavements.				

Cost estimates do not include right of way or relocation costs.

**

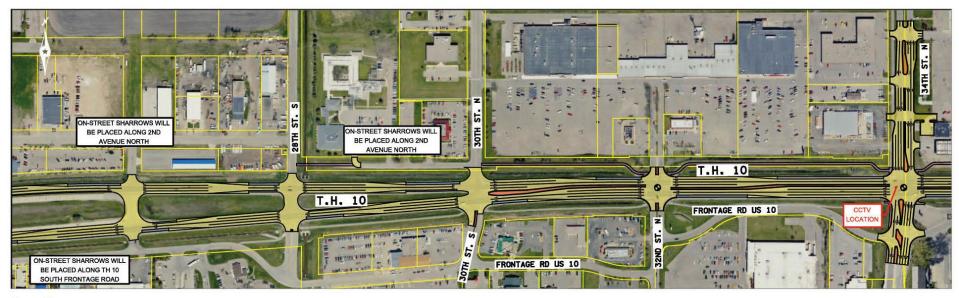
- Upgrades sidewalks and streetscaping.
- Provides opportunity for property redevelopment.
- Enhances ITS on the corridor.

Improves safety.

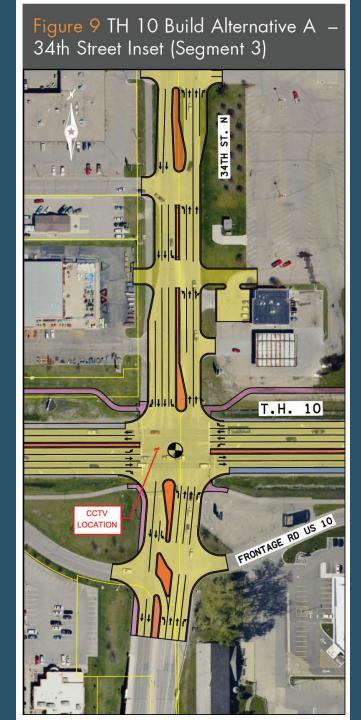
Figure 8 TH 10 Build Alternative A (Segment 3)

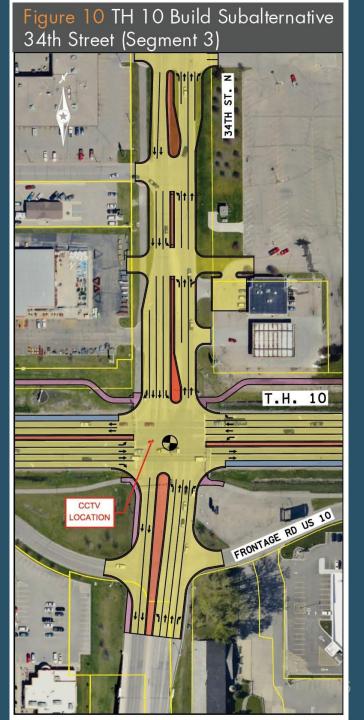


West Segment



East Segment





TH 10 Segment 3 (14th Street to 34th Street)

Alternative	Cost**	Public Comments	SRC Ranking	Does the Alternative Move Forward?
No Build	\$0 (construction)	None Received	Not Recommended	Yes
 Build Alternative A:*** Closes one access point and modifies one access point to 3/4 access. 	\$5.6M (construction)	Mixed	Recommended	Yes
 Subalternative 34th Street:*** Closes one access point and modifies one access point to right- in, right-out access. 	\$0 (construction)	Mostly Negative	Not Recommended	No

•

•

•

•

- ** Cost estimates do not include right of way or relocation costs.
- *** Each Build Alternative and Subalternative has the following impacts:
 - Improves pavements.
 - Enhances ITS on the corridor.
 - Reduces queues at 21st Street and 34th Street.
 - Extends northbound right-turn lane at 21st Street.
- Enhances streetscape.
- Includes 500 s.f. of ROW acquisition.
 - Upgrades/add new sidewalks, on-street sharrows, and multiuse trails.
- Provides opportunity for property redevelopment.

Downtown Roadway / Rail System Analysis

 Conducted an analysis of varying roadway modifications to improve adjacent roadway network in relation to at-grade rail crossings at 8th,11th and 14th Streets



Downtown Roadway / Rail System Analysis

- The alternatives evaluated included:
 - Base Condition ~ CTC preemption and signal timing improvements and flashing yellow arrow (implementation by City of Moorhead)
 - Alternative 1: Base + 11th and 14th Street converted to one-ways
 - Alternative 2: Base + 14th Street one-way NB
 - Alternative 3: Base + convert 8th Street NB curb lane to a right-turn lane
 - Alternative 4: Base + jurisdictional transfer to 11th Street and geometric improvements (closely related to Segment 2 – Build Alt. B)
 - Alternative 5: Alternative 4 + grade separation of RR tracks along 11th Street

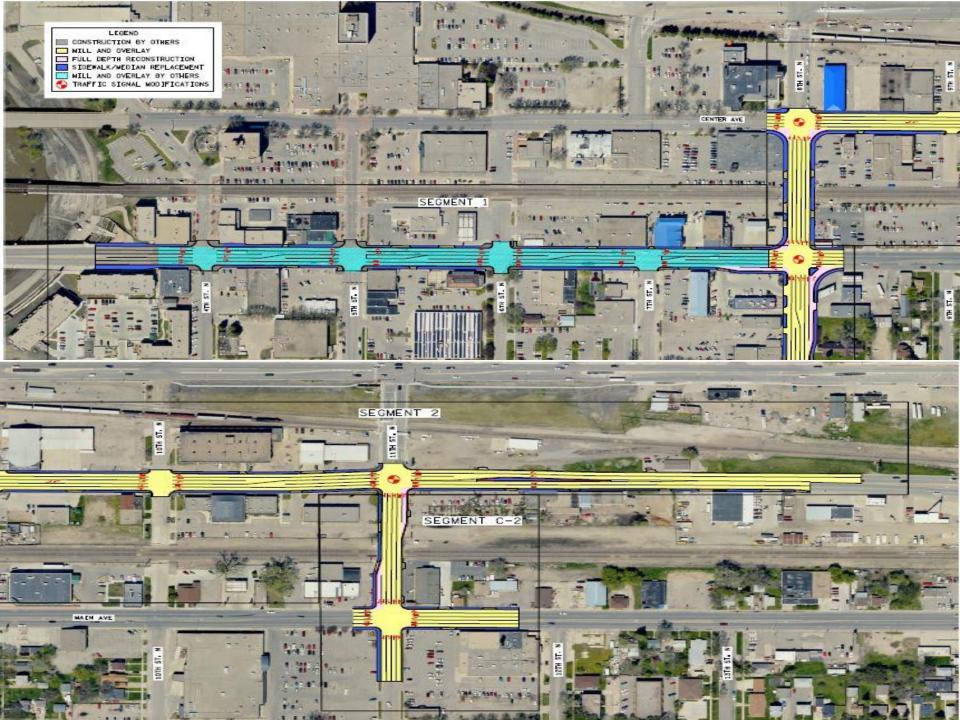
Downtown Roadway / Rail System Analysis

Improvement Condition	Network Travel Time (Total Hours)				Network Average Delay (Sec/Veh)			Veh)
Condition	A.M.	Peak	P.M. Peak		A.M. Peak		P.M. Peak	
Existing Conditions	164	22	310		71	-	134	-
Base Conditions	160	-2.4%	292	-5.8%	67	-5.6%	121	-9.7%
Alternative 4	157	-4,3%	272	-12.3%	65	-8.5%	105	-21.6%
Alternative 5	133	-18.9%	212	-31.6%	43	-39.4%	65	-51.5%

Note: As each successive alternative builds on the previous one, the percentage reductions in total hours and seconds/vehicle represent cumulative reductions compared to existing conditions as opposed to the incremental reductions of moving from one alternative to the next.

TH 10 Implementation Plan

- 1. Implement the Campbell Technologies Corporation recommended railroad preemption operation improvements (2013)
- Pilot year of collaborative, corridor-based competitive solicitation process for MnDOT TH projects called the Corridor Investment Management Strategy (CIMS). Moorhead and MnDOT are working together to develop a grant application that would cover Segments 1 and 2 of TH 10. Solicitation deadline for grants is April 30, 2013. Projects selected must be let by June 5, 2015 or earlier.
- 3. CIMS application includes the following for Segments 1 and 2 of TH 10
 - ADA improvements
 - Pavement Rehabilitation
 - Intersection geometric improvements
 - ITS
- 4. TH 10 CIMS project cost is estimated to be \$2.2 million. Local system costs = \$257,750; TH 10 system costs = \$1,937,750 of which 90% will by CIMS grant and 10% will be local cost. Total City cost = \$450,000.



TH 10 Implementation Plan (continued)

4. MnDOT's long term desire to reduce the atgrade crossing of TH 10 and TH 75 by either grade separating the crossing, re-routing the alignment of the TH's, or a combination of both. Moorhead's long term desire to construct a grade separation in downtown Moorhead. This will result in a future study to determine the best option to reduce vehicle/rail exposures on the TH systems and to improve vehicle/train operations in downtown Moorhead.

TH 75 20TH AVENUE SOUTH TO MAIN AVENUE

TH 75 Corridor Issues

- Pavement Conditions
 - MnDOT RQI is poor
- High Number of Access Points
 - 58 access points per mile; exceeds standard in Moorhead City Code by 3 times
- Traffic Operations
 - Queues at 12th Ave S exceed 250 ft.



TH 75 Corridor Issues

- High Vehicle Crash Locations
 - Critical crash rates high at intersections of 20th Ave S, 12th Ave S, and 4th Ave S
- Bicycle and Pedestrian Safety and Mobility

 ADA compliance along sidewalks
 Bicycle and pedestrian gaps

Figure 14 TH 75 Build Subalternative A



South Segment



North Segment

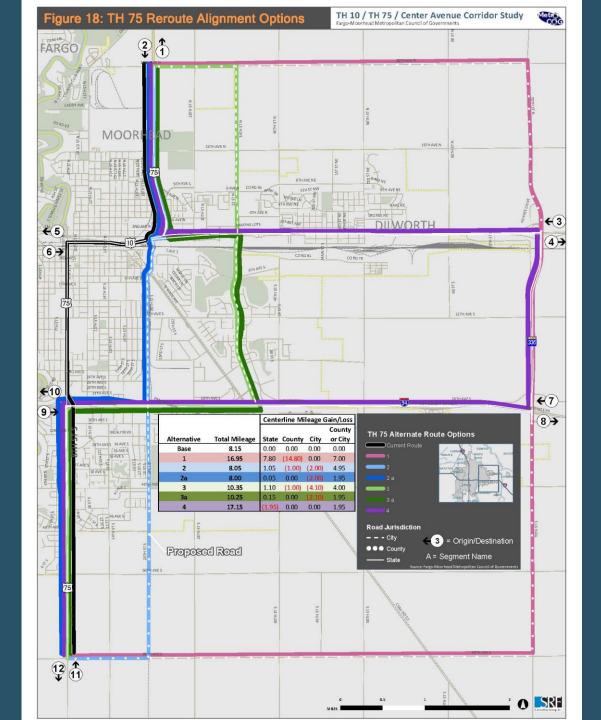
TH 75 (20th Avenue S to TH 10)

Alternative	Cost**	Public Comments	SRC Ranking	Does the Alternative Move Forward?
No Build	\$0 (construction)	None Received	Not Recommended	Yes
 Build Alternative A Improves pavements and utilities. Reduces queues at 12th Avenue South. Improves safety. Closes four access points. Includes 14,700 s.f. of ROW acquisition. Upgrades sidewalks and streetscapes. 	\$3.5M (rehabilitation)	Mostly Positive	Recommended	Yes

** Cost estimates do not include right of way or relocation costs.

Potential TH 75 Reroute Options

- Six reroute options were evaluated to determine the quantitative and qualitative benefits or impacts of transferring TH 75
- Conducted a preliminary screening evaluation based on the following criteria:
 - Jurisdictional mileage changes
 - Origin-Destination patterns of traffic in the area between select locations
 - Travel times between defined termini
 - Potential traffic diversion that may occur
 - Land use compatibility between routes
 - Corridor access comparison
 - Corridor safety comparison
 - Potential operational benefits or concerns
 - Planning level cost estimates



TH 75 Implementation Plan

- MnDOT determined that re-routing the alignment of TH 75 outside of downtown Moorhead is not beneficial to them if TH 10 stays as a corridor through the downtown with an at-grade rail crossing.
- 2. TH 75 would be eligible for future NHPP funding.
- 3. The TH 75 crossing of the railroad will also result in a future study to determine the best option to reduce vehicle/rail exposures on the TH systems and to improve vehicle/train operations in downtown Moorhead.

Next Steps

- Finalize ROW Costs with MnDOT Staff
- Get Feedback from the Public on Recommendations
- Finalize Report
- Move toward Environmental Documentation Phase
- Continue development of CIMS application

Project Implementation Timeline

2013	 MnDOT TH 10/TH 75 Project (Pavement/ADA) Moorhead Signal/Preemption Improvement Project
2014/ 2015	 Additional Grade Separation Study for TH 10/75 in Downtown Moorhead Possible TH 10/TH 75 Project (resulting from CIMS)
2020+	 TH 75 (20th Ave S to Main Ave) – not part of CIMS Center Avenue Reconstruction

Who do I contact for more information?

Peggy Harter, P.E. Senior Transportation Planner Metro COG (701) 232-3242 Ext. 33 harter@fmmetrocog.org



SRF Consulting Staff:

Brian Shorten (763) 249-6713 or bshorten@srfconsulting.com Craig Vaughn (763) 249-6774 or cvaughn@srfconsulting.com Rick Lane (701) 237-0010 or rlane@srfconsulting.com